GRANTS PASS, OREGON



ADDRESS

515 Rogue River Hwy, Grants Pass, OR 97527

AVAILABLE

Building Size: ± 10,885 SF

Property Size: Four parcels totaling 1.15 AC

RENTAL RATE


Please call for details

TRAFFIC COUNTS

Rogue River Hwy - 11,566 ADT ('22)

HIGHLIGHTS

- Prime location offers great visibility from both Rogue River Hwy (Hwy 99) and Hwy 199
- High growth area with strong redevelopment potential
- General Commercial (GC) zoning by City of Grants Pass allows for drive-thru use
- Currently operating as a full service restaurant/bar with 2nd floor apartment (availability starting in September 2022)
- Nearby tenants include Safeway, Walgreens, Planet Fitness, Dutch Bros, Les Schwab and Bi-Mart
- Traffic counts for Rogue River Hwy are 11,566 ADT

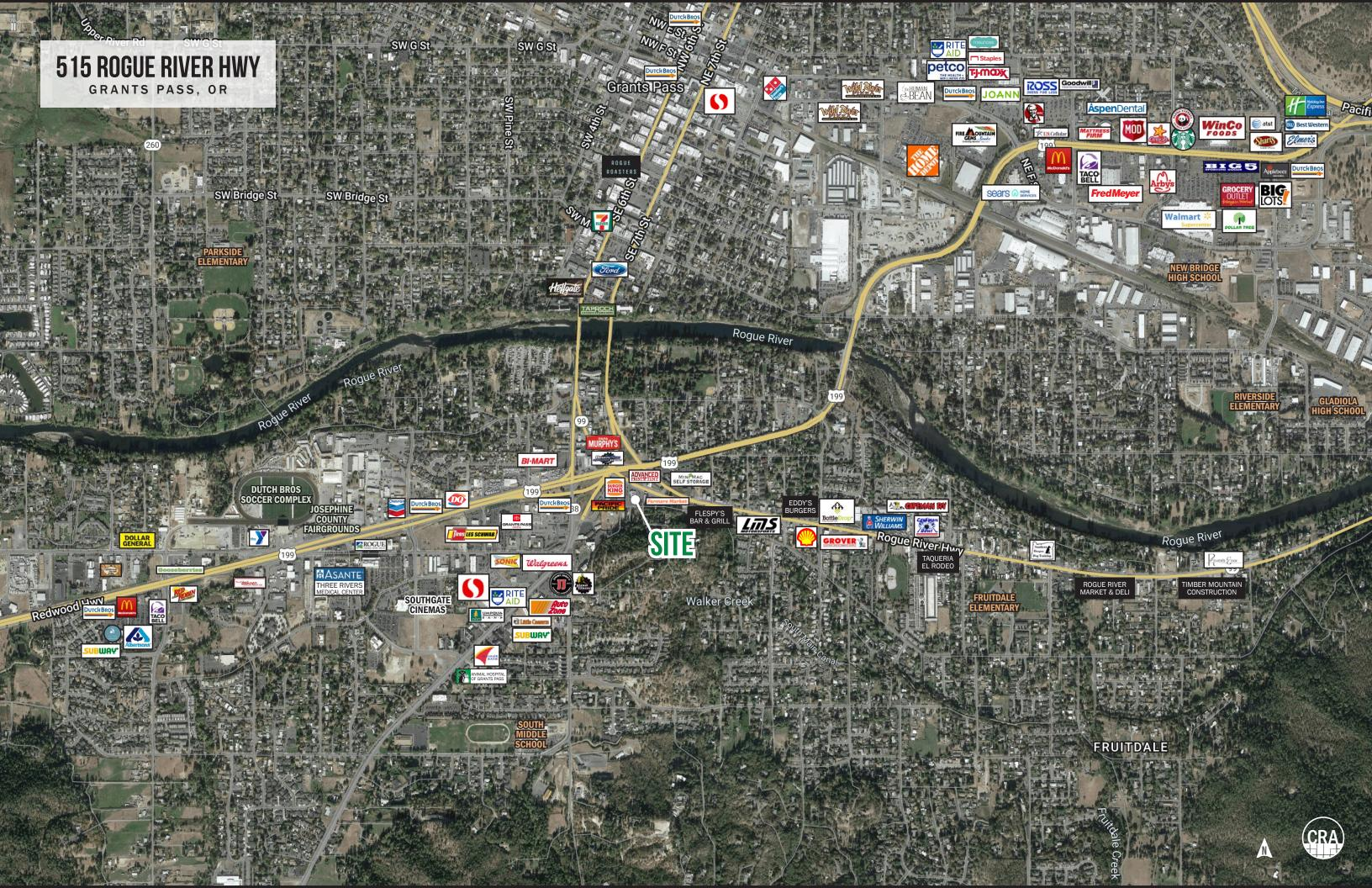














GRANTS PASS, OR

TOTAL EXTERIOR AREA: 9,252 SF TOTAL INTERIOR AREA: 8,940 SF







GRANTS PASS, OR

TOTAL EXTERIOR AREA: 711 SF TOTAL INTERIOR AREA: 605 SF



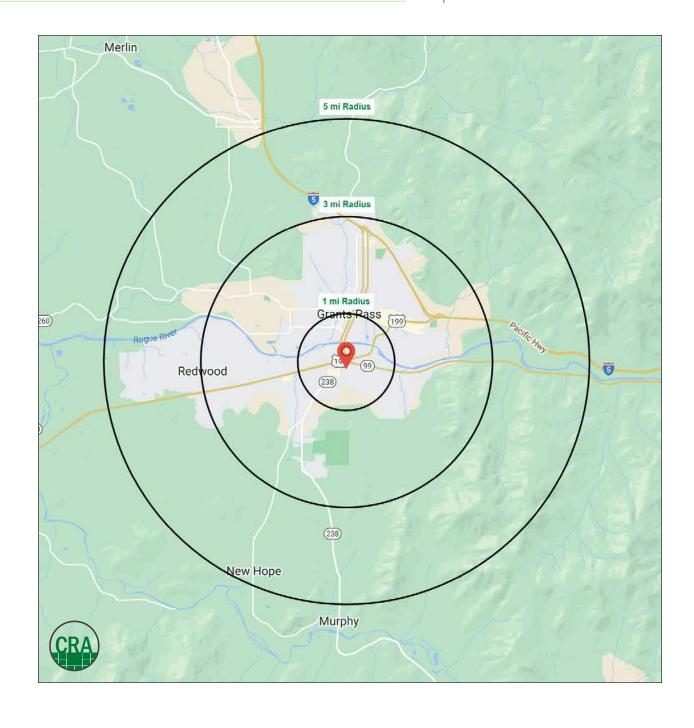


GRANTS PASS, OR

DEMOGRAPHIC SUMMARY

Source: Regis – SitesUSA (2022)	1 MILE	3 MILE	5 MILE
Estimated Population 2021	9,797	45,381	56,045
Projected Population 2026	10,030	46,563	57,475
Average HH Income	\$59,425	\$66,571	\$69,816
Median Home Value	\$213,728	\$259,282	\$271,692
Daytime Demographics 16+	10,064	38,139	44,992

39.7 Median Age



Summary Profile

2010-2020 Census, 2021 Estimates with 2026 Projections Calculated using Weighted Block Centroid from Block Groups



Lat/Lon: 42.4244/-123.329

515 Rogue River Hwy	1 mi	3 mi	5 mi
Grants Pass, OR 97527	radius	radius	radius
Population			
2021 Estimated Population	9,797	45,381	56,045
2026 Projected Population	10,030	46,563	57,475
2020 Census Population	9,897	45,203	55,986
2010 Census Population	9,197	41,867	51,811
Projected Annual Growth 2021 to 2026	0.5%	0.5%	0.5%
Historical Annual Growth 2010 to 2021	0.6%	0.8%	0.7%
2021 Median Age	39.7	41.3	43.0
Households			
2021 Estimated Households	4,087	18,392	22,636
2026 Projected Households	4,336	19,549	24,042
2020 Census Households	4,121	18,288	22,598
2010 Census Households	3,973	17,483	21,563
Projected Annual Growth 2021 to 2026	1.2%	1.3%	1.2%
Historical Annual Growth 2010 to 2021	0.3%	0.5%	0.5%
Race and Ethnicity			
2021 Estimated White	83.0%	83.7%	84.5%
2021 Estimated Black or African American	0.6%	1.1%	0.9%
2021 Estimated Asian or Pacific Islander	1.2%	1.3%	1.2%
2021 Estimated American Indian or Native Alaskan	1.4%	1.2%	1.1%
2021 Estimated Other Races	13.9%	12.7%	12.2%
2021 Estimated Hispanic	11.9%	10.7%	10.0%
Income			
2021 Estimated Average Household Income	\$59,425	\$66,571	\$69,816
2021 Estimated Median Household Income	\$45,295	\$51,409	\$53,156
2021 Estimated Per Capita Income	\$25,144	\$27,240	\$28,428
Education (Age 25+)			
2021 Estimated Elementary (Grade Level 0 to 8)	1.9%	1.6%	1.5%
2021 Estimated Some High School (Grade Level 9 to 11)	10.2%	7.3%	7.2%
2021 Estimated High School Graduate	32.7%	32.4%	32.7%
2021 Estimated Some College	33.3%	32.0%	31.7%
2021 Estimated Associates Degree Only	8.7%	9.4%	9.1%
2021 Estimated Bachelors Degree Only	7.7%	10.3%	10.8%
2021 Estimated Graduate Degree	5.6%	7.0%	7.0%
Business			
2021 Estimated Total Businesses	790	2,543	2,856
2021 Estimated Total Employees	6,173	19,928	21,587
2021 Estimated Employee Population per Business	7.8	7.8	7.6
2021 Estimated Residential Population per Business	12.4	17.8	19.6





Licensed brokers in Oregon & Washington

